

Figure 50: Item 11 - Proposed Lot Size Maps (LSZ)

<u>Item 12: Multiple lots on Edgewater Drive and Lakeview Road, MORISSET PARK</u>

The following maps illustrate the proposed amendments to LMLEP 2014:

- Figure 51: Item 12 Aerial photograph of subject land
- Figure 52: Item 12 Existing Land Zoning Map (LZN)
- Figure 53: Item 12 Proposed Land Zoning Map (LZN)
- Figure 54: Item 12 Existing Land Reservation Acquisition Map (LRA)
- Figure 55: Item 12 Proposed Land Reservation Acquisition Map (LRA)
- Figure 56: Item 12 Existing Height of Buildings Map (HOB)
- Figure 57: Item 12 Proposed Height of Buildings Map (HOB)
- Figure 58: Item 12 Existing Lot Size Maps (LSZ)
- Figure 59: Item 12 Proposed Lot Size Maps (LSZ)



Figure 51: Item 12 - Aerial photograph of subject land

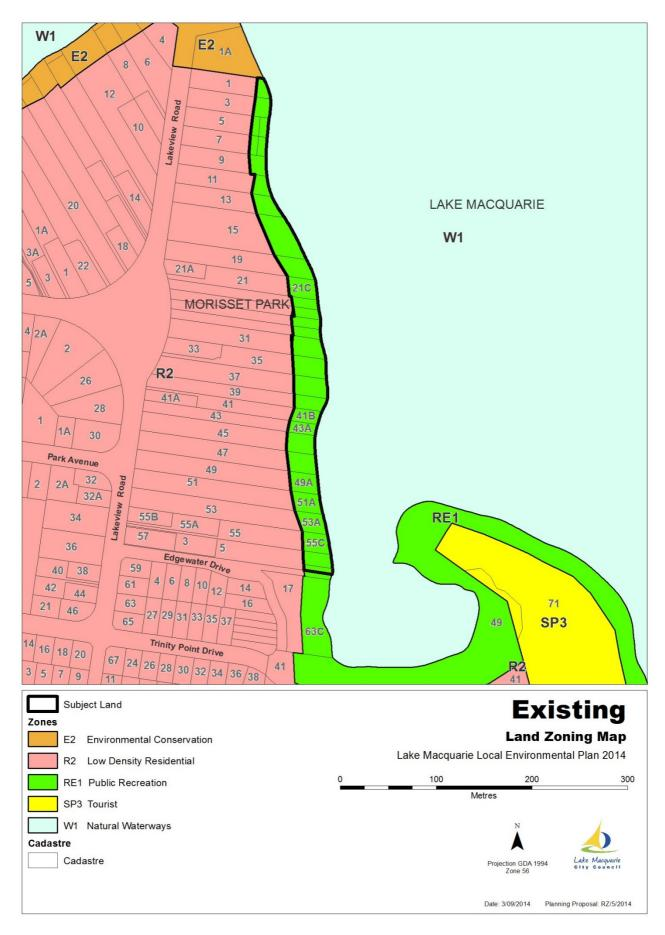


Figure 52: Item 12 - Existing Land Zoning Map (LZN)

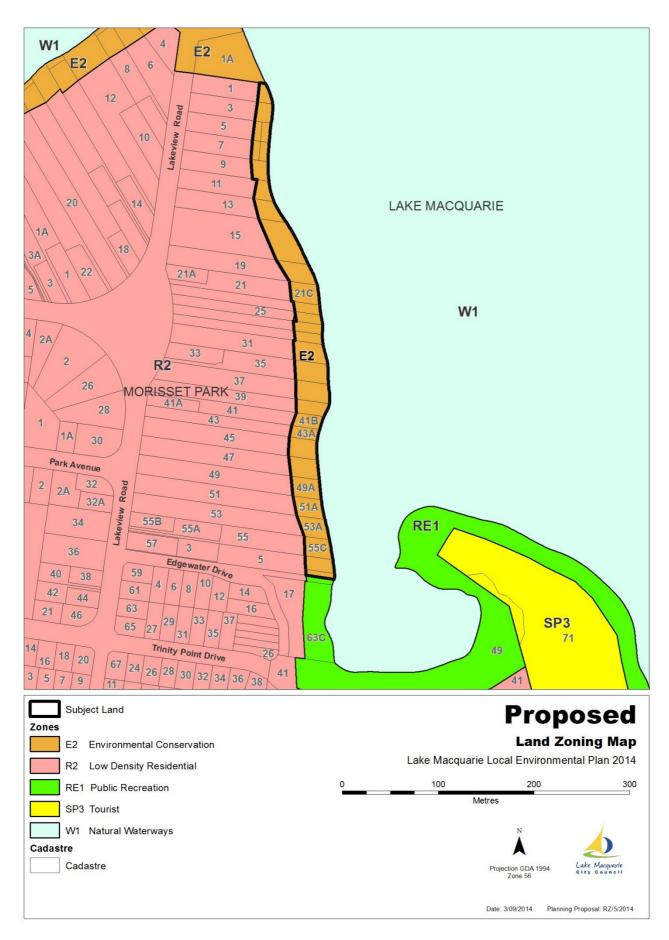


Figure 53: Item 12 - Proposed Land Zoning Map (LZN)

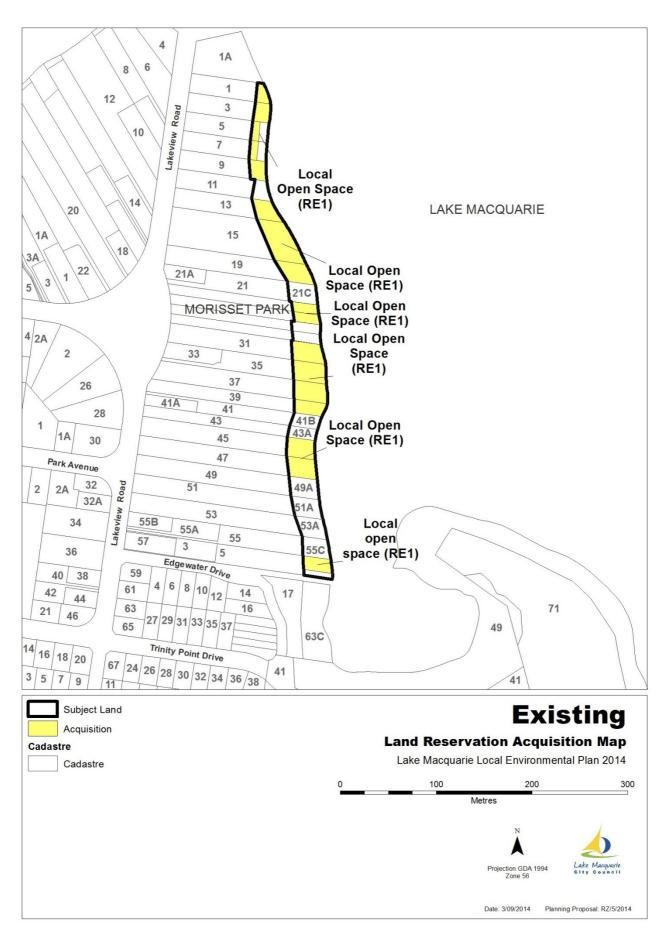


Figure 54: Item 12 - Existing Land Reservation Acquisition Map (LRA)

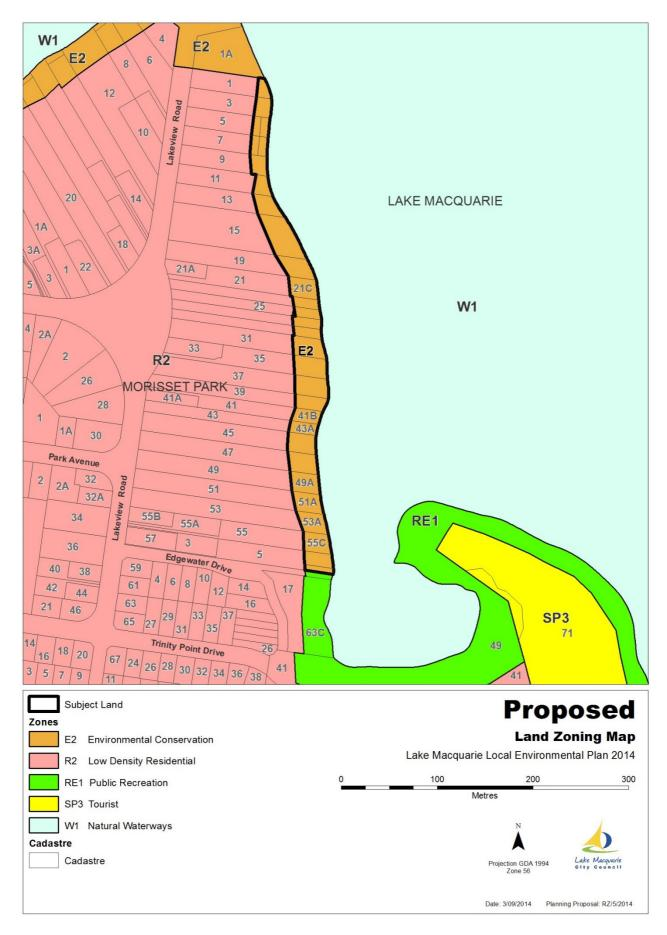


Figure 55: Item 12 - Proposed Land Reservation Acquisition Map (LRA)



Figure 56: Item 12 - Existing Height of Buildings Map (HOB)



Figure 57: Item 12 - Proposed Height of Buildings Map (HOB)

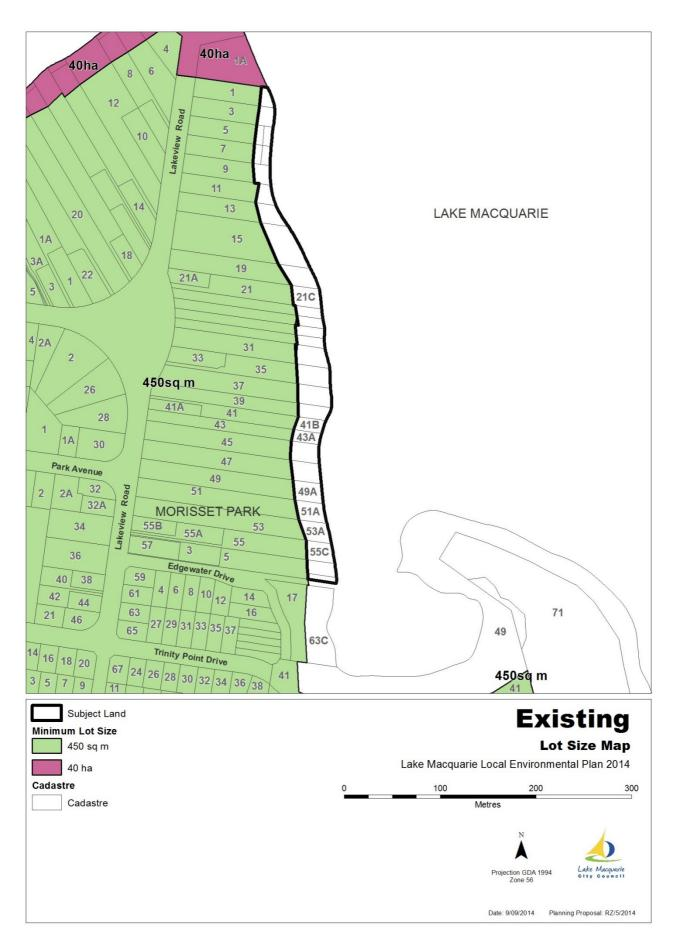


Figure 58: Item 12 - Existing Lot Size Maps (LSZ)

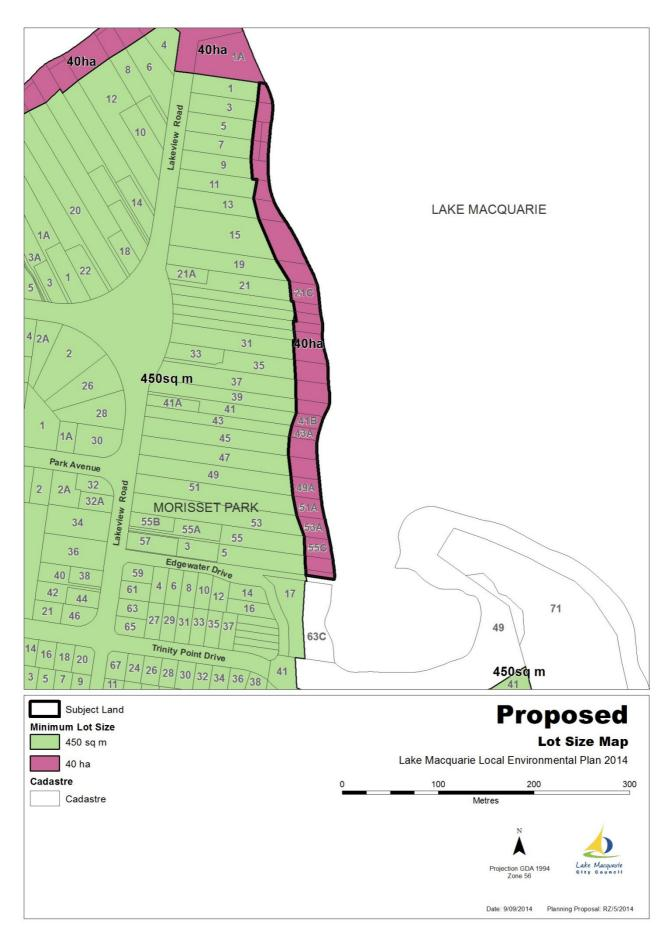


Figure 59: Item 12 - Proposed Lot Size Maps (LSZ)

Item 13: 46 and 63 Advantage Avenue, MORISSET

The following maps illustrate the proposed amendments to LMLEP 2014:

- Figure 60: Item 13 Aerial photograph of subject land
- Figure 61: Item 13 Existing Land Zoning Map (LZN)
- Figure 62: Item 13 Proposed Land Zoning Map (LZN)
- Figure 63: Item 13 Existing Land Reservation Acquisition Map (LRA)
- Figure 64: Item 13 Proposed Land Reservation Acquisition Map (LRA)
- Figure 65: Item 13 Existing Height of Buildings Map (HOB)
- Figure 66: Item 13 Proposed Height of Buildings Map (HOB)
- Figure 67: Item 13 Existing Lot Size Maps (LSZ)
- Figure 68: Item 13 Proposed Lot Size Maps (LSZ)




Figure 60: Item 13 - Aerial photograph of subject

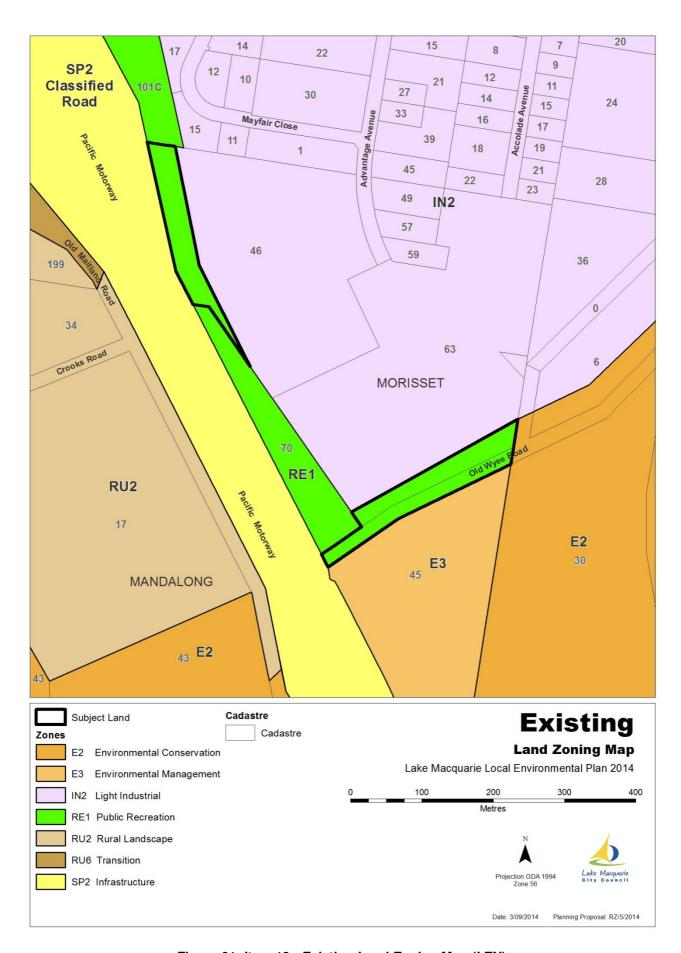


Figure 61: Item 13 - Existing Land Zoning Map (LZN)

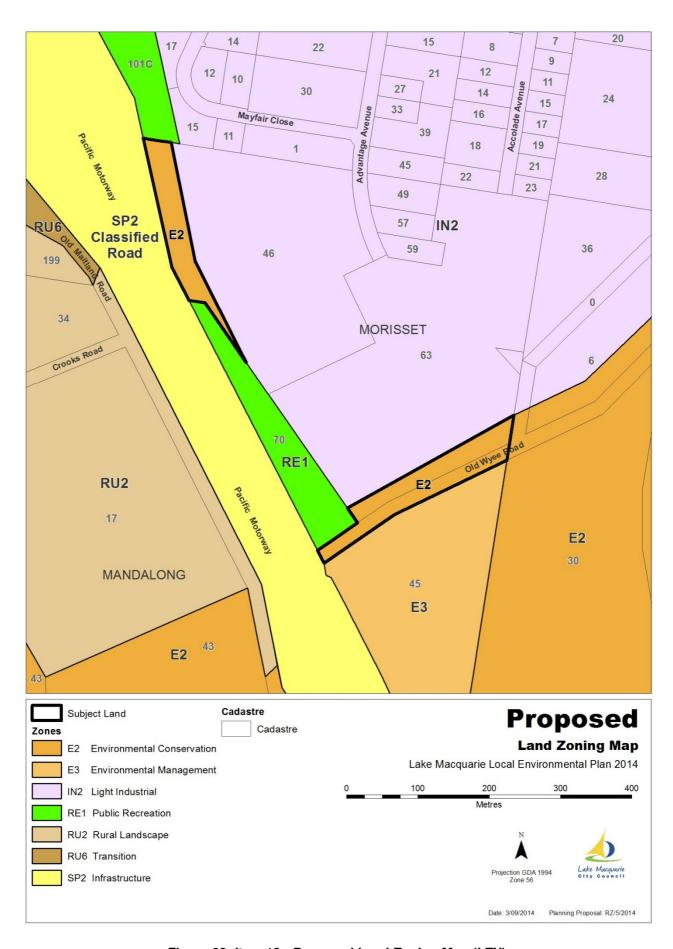


Figure 62: Item 13 - Proposed Land Zoning Map (LZN)

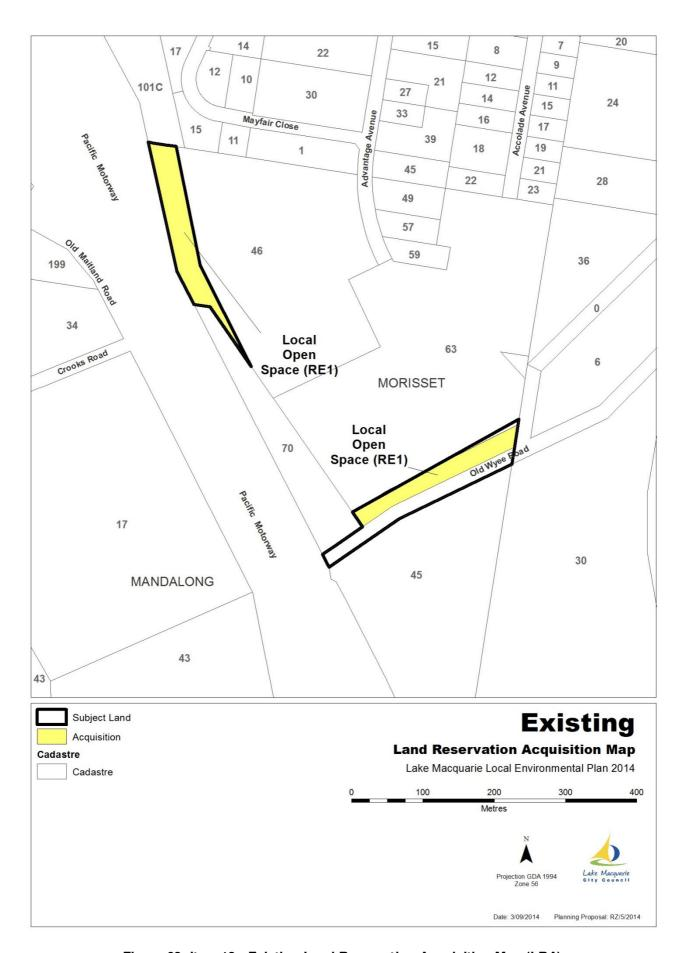


Figure 63: Item 13 - Existing Land Reservation Acquisition Map (LRA)

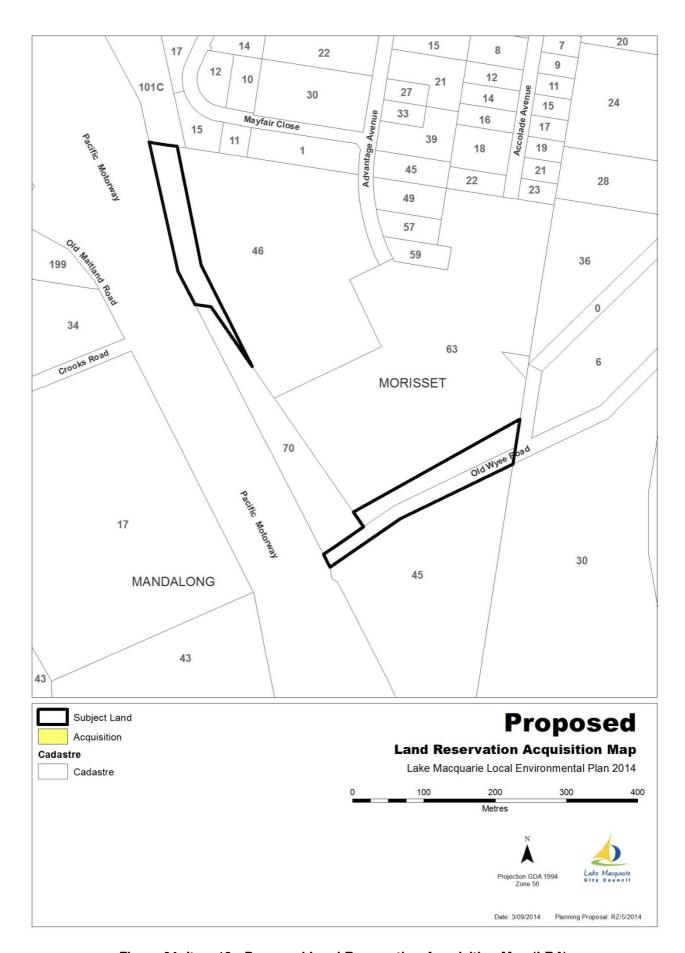


Figure 64: Item 13 - Proposed Land Reservation Acquisition Map (LRA)

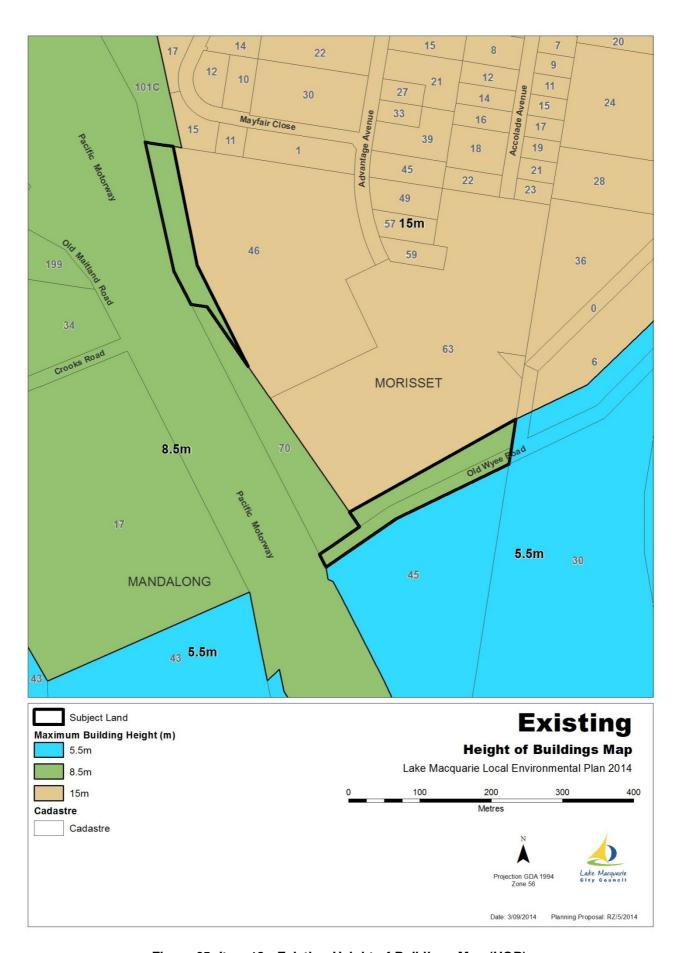


Figure 65: Item 13 - Existing Height of Buildings Map (HOB)

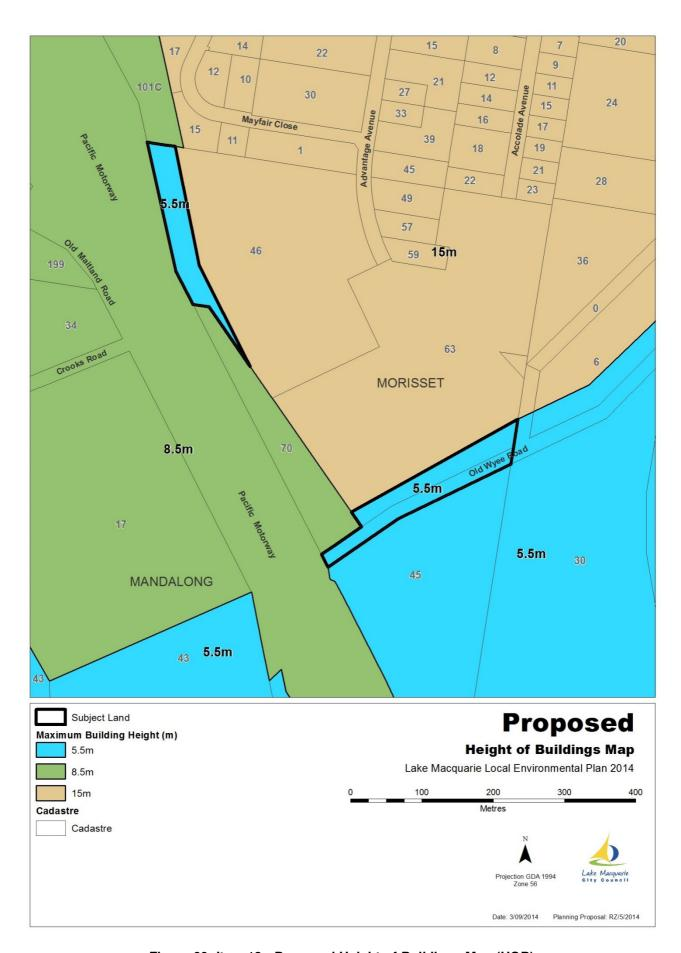


Figure 66: Item 13 - Proposed Height of Buildings Map (HOB)

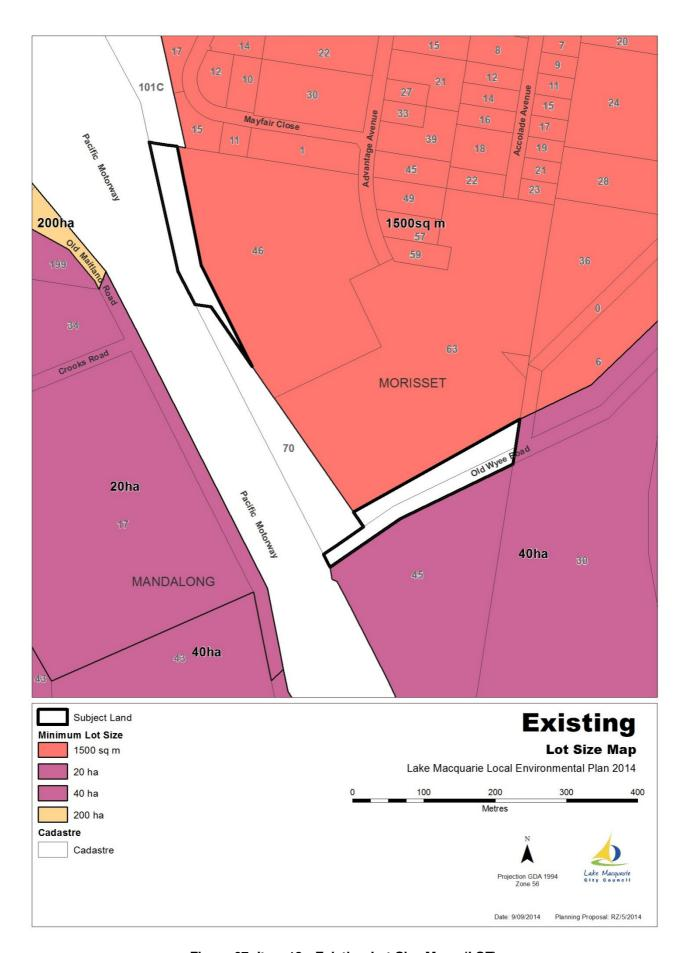


Figure 67: Item 13 - Existing Lot Size Maps (LSZ)

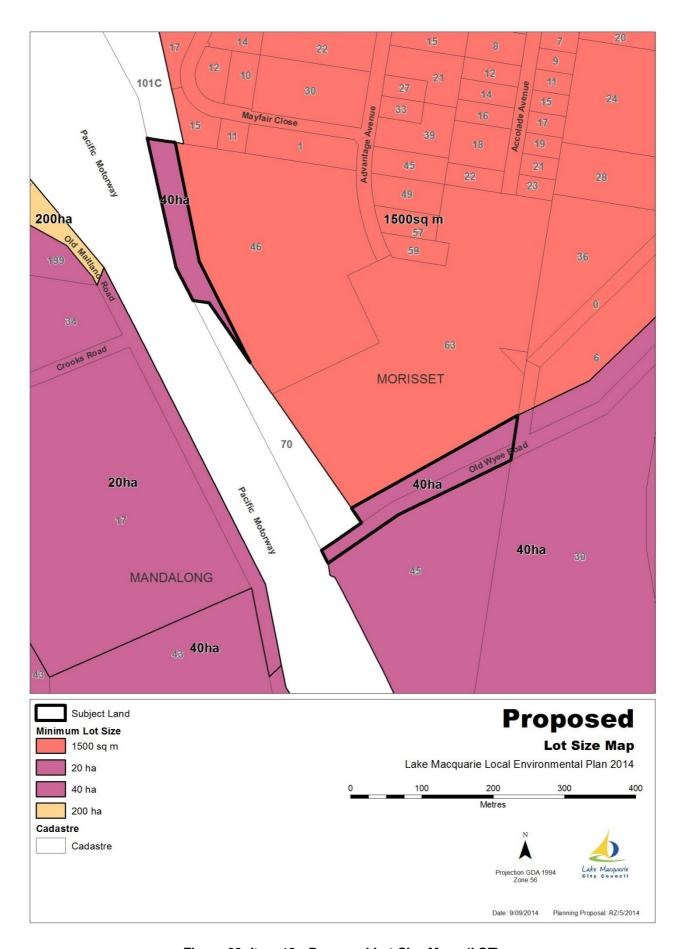


Figure 68: Item 13 - Proposed Lot Size Maps (LSZ)